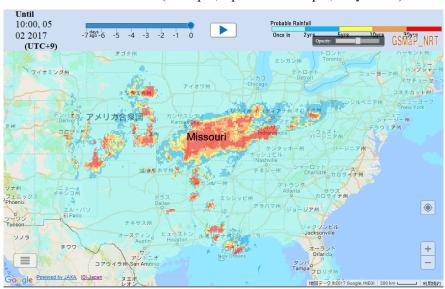
USA (Midwest and South) FLOODS			
Country and Districts	USA (Midwest and South) Texas, Arkansas, Missouri, Mississippi, Oklahoma, Alabama, Illinois, etc.	Death	13
Date of Occurrence	April 29, 2017	Missing	no data
Outline	Severe storms slammed South through Midwest with deadly flooding, tornadoes and even snow. Multiple rivers overflowed.		

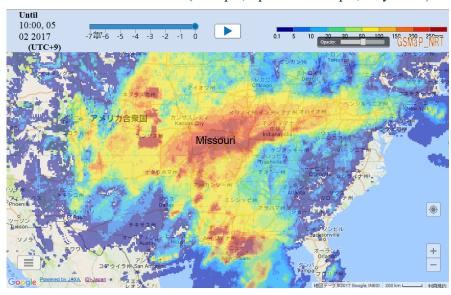
Precipitation Data from GFASII (Global Flood Alert System Ver.2)

GRASII is operated by Infrastructure Development Insutitute-Japan

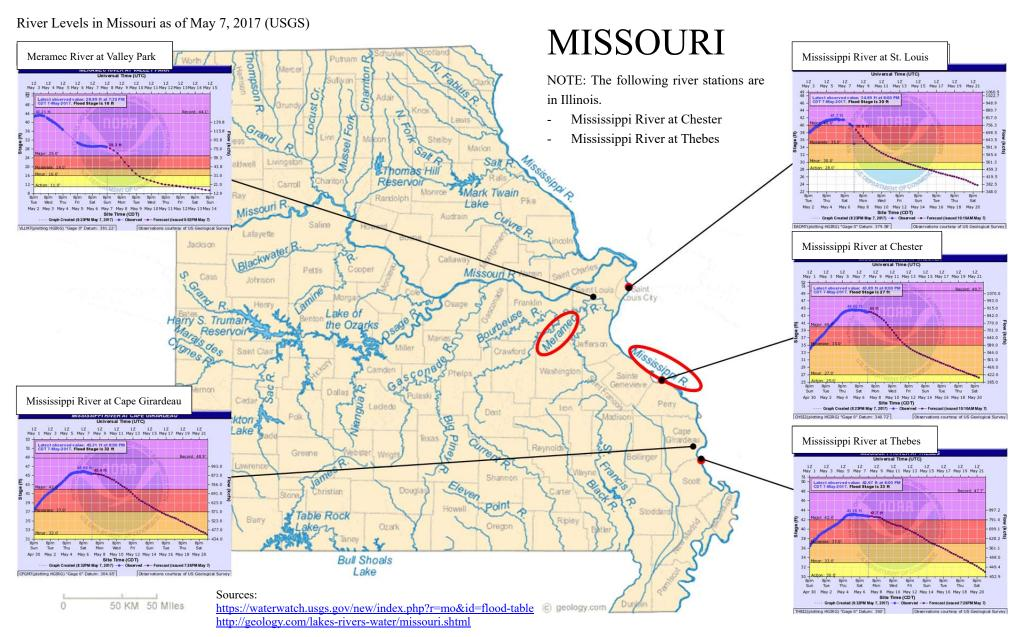
72 Hours Probable Rainfall (10:00pm, April 28 - 10:00pm, May 1 JST)



72 Hours Accumulated Rainfall (10:00pm, April 28 - 10:00pm, May 1 JST)



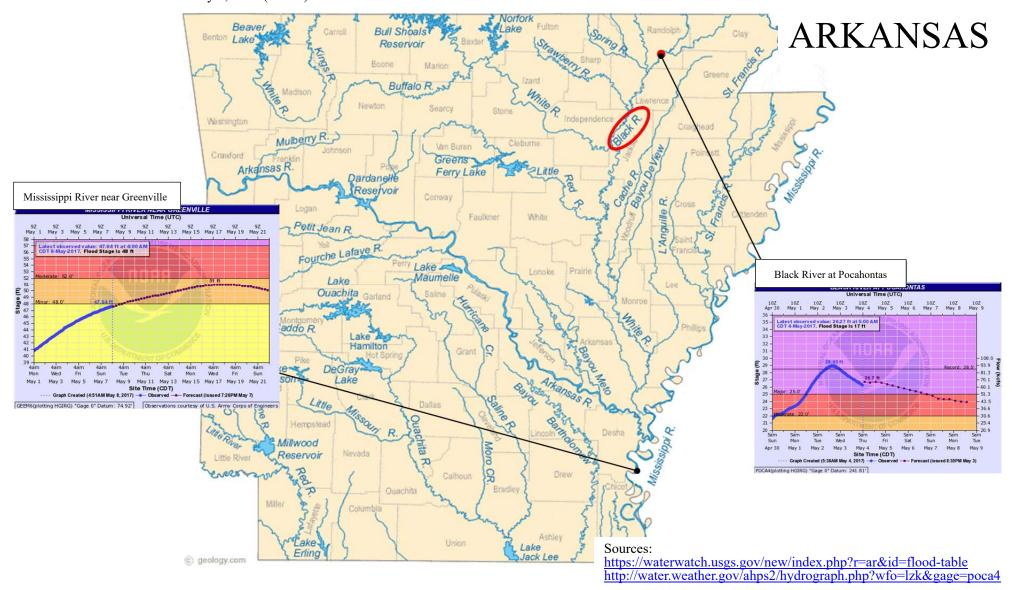






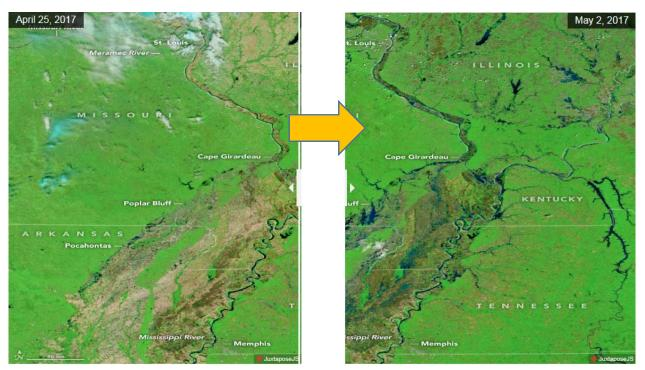
一般社団法人 国際建設技術協会 Infrastructure Development Institute - Japan

River Levels in Arkansas as of May 4, 2017 (USGS)





BEFORE AFTER



Source: https://earthobservatory.nasa.gov/IOTD/view.php?id=90171